

### Information of the activities of the International Sava River Basin Commission

Samo Grošelj Deputy Secretary, ISRBC




## PA4: Sava RBM Plan

#### • 2<sup>nd</sup> Sava River Basin Analysis Report

- Final draft under finalization
- It will be sent to ISRBC members for adoption

#### • Significant Water Management Issues

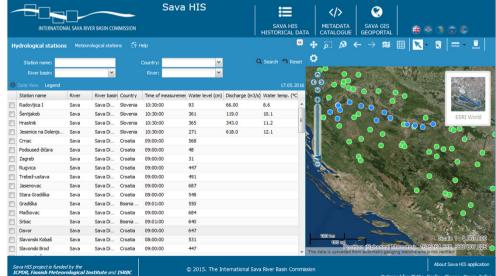
- Open for public consultation from July 29 until October 20, 2016 (http://savacommission.org/announce\_detail/63)
- Final draft under finalization
- It will be sent to ISRBC members for adoption



## PA4: Establishment of Sava GIS



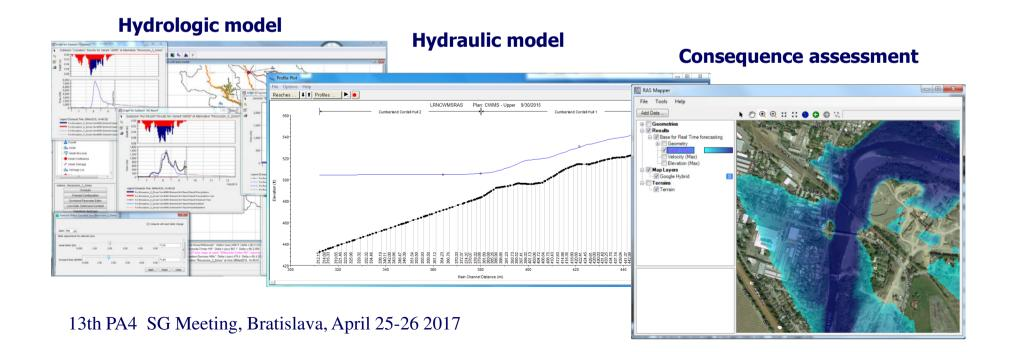
- Sava GIS established:
  - Data from the 1<sup>st</sup> Sava RBM Plan publicaly *available on <u>http://savagis.org</u>*
  - Data from 2<sup>nd</sup> SRBA available for registered users
- Sava Hydrological Information System (Sava HIS):
  - real time and historical data from selected GS available on <u>http://savahis.org</u>
  - Data hub for Flood Forecasting and Warning System (FFWS) under development





## PA5: Flood management

- 'WBIF project'
  - Sava FRM Plan- kick-off meeting on April 26, 2017
  - Sava Flood Forecasting and Warning System release 0.1 finnished
- **Upgrade of models** (USACE support) *distributed to the institutions*





# Other projects/activities

- Sediment management
  - Protocol on sediment management ratified by BA, HR and RS
  - Establishment of sediment monitoring system in SRB (supported by UNESCO Venice Office):
    - Installation of equipment in Sremska Mitrovica (RS) *finnished* and Slavonski Brod (HR)- *under finalization*
    - Upgrade of SavaHIS *finished*
    - Programme for development of SSMP *under finalization*
    - Workshop on sediment management, monitoring and modelling *(held on March 22, 2017)*





# Other projects/activities

- **Consideration of intersectoral linkages** (water, food, energy, navigation, tourism, environment)
  - **Sava Nexus** *finnished* (available on <u>http://savacommission.org/news\_detail/163/1</u>)
  - Drina Nexus Assessment
    - o 3 workshops *organized*

(April 21-22, 2016 in Podgorica (ME), Nov. 8-10, 2016 in Belgrade (RS) and March 19-20, 2017 in Sarajevo (BA))

• Final report *under finalization* 



Reconciling resource uses in transboundary basins: assessment of the water-food-energy-ecosystems nexus








# Other projects/activities

- Tourism development
  - Wetlands Ecotourism in the Danube River Basin (Danube Wets Ecotour)
    - Project parners: (REC- Lead Partner, ISRBC, wetlands managers/water agencies from SI, HR; BA, RS, RO, HU, BG, UA)
    - Main objective
      - To formulate a **long term development framework for enhancing eco-tourism** in small and medium-sized wetland areas within the Danube River Basin in order to increase the touristic value of wetlands

Project proposal under preparation!





## **Public Participation**

- Strengthening public participation and stakeholder involvement in the SRB
  - Youth Parliament initiative
    - web page: <u>http://sava-youthparliament.com/</u> *established*
    - Facebook: <u>https://www.facebook.com/SavaYouth/</u> *established*
    - **6<sup>th</sup> Youth parliament** *will be held* in Belgrade (RS) (June 2-3, 2017)
      - Theme "Climate Changes"



13th PA4 SG Meeting, Bratislava, April 25-26 2017

#### **Contact information**

#### International Sava River Basin Commission

Kneza Branimira 29

10000 Zagreb

Croatia

www.savacommission.org

